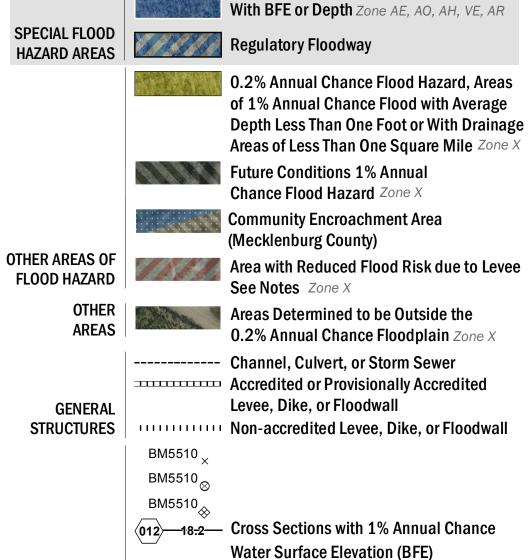


#### FLOOD HAZARD INFORMATION

SEE FIS REPORT FOR ZONE DESCRIPTIONS AND INDEX MAP

Without Base Flood Elevation (BFE)



(8) - - - - Coastal Transect

OTHER

**FEATURES** 

—--- Coastal Transect Baseline

**Profile Baseline** 

Limit of Study

**Hydrographic Feature** 

**Jurisdiction Boundary** 

#### this FIRM is provided in digital format by the NCFMP. Base map information shown on this FIRM was provided in digital format by the NCFMP. The source of this information can be determined from the metadata available in the digital FLOOD database and in the Technical Support Data Notebook (TSDN). ACCREDITED LEVEE NOTES TO USERS: If an accredited levee note appears on this panel check with your local community to obtain more information, such as the estimated level of protection provided (which may exceed the

parties should visit the FEMA Website at http://www.fema.gov/business/nfip/index.shtm.

For information and questions about this map, available products associated with this FIRM including

historic versions of this FIRM, how to order products or the National Flood Insurance Program in general

For community and countywide map dates refer to the Flood Insurance Study report for this jurisdiction.

please call the FEMA Map Information eXchange at 1-877-FEMA-MAP (1-877-336-2627) or visit the FEMA Map

Service Center website at http://msc.fema.gov. An accompanying Flood Insurance Study report, Letter of Map

Revision (LOMR) or Letter of Map Amendment (LOMA) revising portions of this panel, and digital versions of this FIRM may be available. Visit the North Carolina Floodplain Mapping Program website at http://www.ncfloodmaps.com

Communities annexing land on adjacent FIRM panels must obtain a current copy of the adjacent panel as well as

the current FIRM Index. These may be ordered directly from the Map Service Center at the number listed above.

To determine if flood insurance is available in the community, contact your Insurance agent or call the National

used together: the Digital Flood Hazard Database, the Water Surface Elevation Rasters, the digitally derived,

Flood Insurance Study (FIS) means an examination, evaluation, and determination of flood hazards, corresponding

water surface elevations, flood hazard risk zones, and other flood data in a community issued by the North Carolina Floodplain Mapping Program (NCFMP). The Flood Insurance Study (FIS) is comprised of the following products

autogenerated Flood Insurance Rate Map and the Flood Insurance Survey Report. A Flood Insurance Survey is a

completed for the NFIP, the digital information, reports and maps are assembled into an FIS. Information shown on

1-percent-annual-chance level) and Emergency Action Plan, on the levee system(s) shown as providing protection.

To mitigate flood risk in residual risk areas, property owners and residents are encouraged to consider flood

insurance and floodproofing or other protective measures. For more information on flood insurance, interested

**NOTES TO USERS** 

or contact the FEMA Map Service Center.

Flood Insurance Program at 1-800-638-6620.

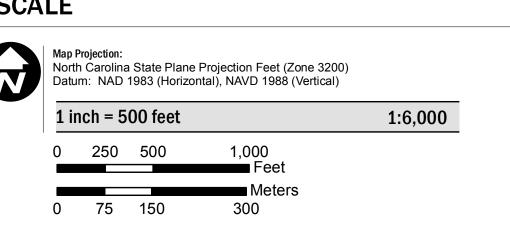
PROVISIONALLY ACCREDITED LEVEE NOTES TO USERS: If a Provisionally Accredited Levee (PAL) note appears on this panel, check with your local community to obtain more information, such as the estimated level of protection provided (which may exceed the 1-percent-annual-chance level) and Emergency Action Plan, on the levee system(s) shown as providing protection. To maintain accreditation, the levee owner or community is required to submit the data and documentation necessary to comply with Section 65.10 of the NFIP regulations. If the community or owner does not provide the necessary data and documentation or if the data and documentation provided indicates the levee system does not comply with Section 65.10 requirements, FEMA will revise the flood hazard and risk information for this area to reflect de-accreditation of the levee system. To mitigate flood risk in residual risk areas, property owners and residents are encouraged to consider flood insurance and floodproofing or other protective measures. For more information on flood insurance, interested parties should visit the FEMA Website at http://www.fema.gov/business/nfip/index.shtm.

### COASTAL BARRIER RESOURCES SYSTEM (CBRS) NOTE

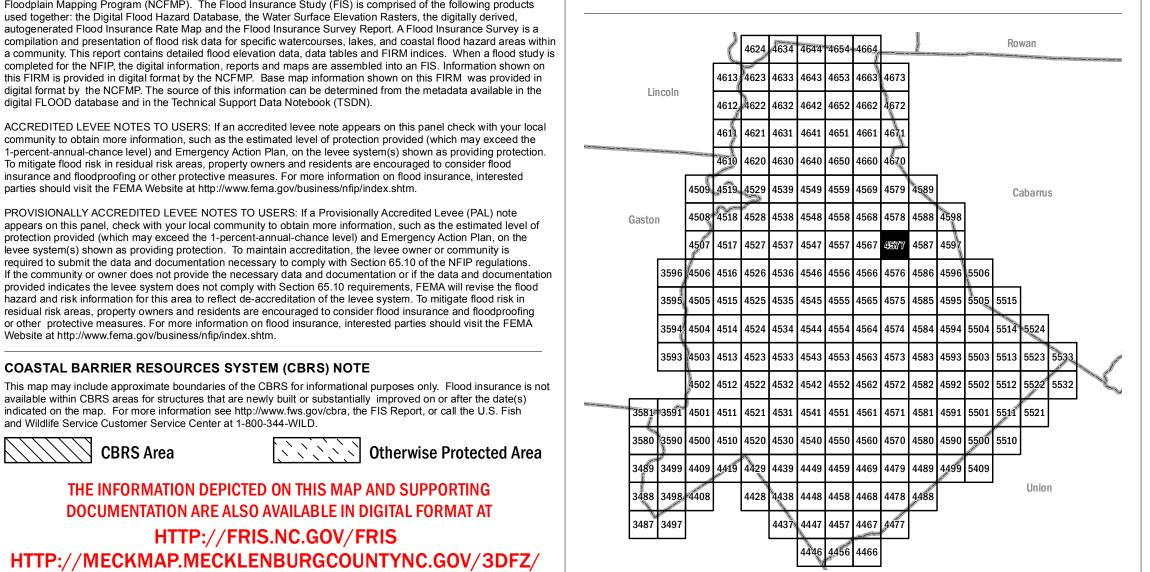
This map may include approximate boundaries of the CBRS for informational purposes only. Flood insurance is not available within CBRS areas for structures that are newly built or substantially improved on or after the date(s) indicated on the map. For more information see http://www.fws.gov/cbra, the FIS Report, or call the U.S. Fish and Wildlife Service Customer Service Center at 1-800-344-WILD. **CBRS Area Otherwise Protected Area** 

THE INFORMATION DEPICTED ON THIS MAP AND SUPPORTING **DOCUMENTATION ARE ALSO AVAILABLE IN DIGITAL FORMAT AT** HTTP://FRIS.NC.GOV/FRIS HTTP://MECKMAP.MECKLENBURGCOUNTYNC.GOV/3DFZ/

#### **SCALE**



## **PANEL LOCATOR**



# Program NORTH CAROLINA FLOODPLAIN MAPPING PROGRAM NATIONAL FLOOD INSURANCE PROGRAM FLOOD INSURANCE RATE MAP

**NORTH CAROLINA** 

PANEL **4577** 

**Panel Contains:** 

Insurance

Flood

National

CHARLOTTE, CITY OF

COMMUNITY

CID PANEL SUFFIX 370159 4577



**VERSION NUMBER** 2.3.3.2 **MAP NUMBER** 3710457700K **MAP REVISED** November 16, 2018